


Instinctive Excellence in Property.

For Sale

Development Land c. 1.98 acres (0.801 hectare)

Shore Road Toome Co. Antrim BT41 3NW

DEVELOPMENT LAND





For Sale

Development Land

c. 1.98 acres (0.801 hectare)

Shore Road Toome Co. Antrim BT41 3NW

DEVELOPMENT LAND

Location

The subject site is on the outskirts of Toome, approximately 30 miles north west of Belfast and approximately 1 mile west of the A6 which links the settlement with Londonderry/Derry to the west and Belfast to the east.

This is a semi-rural location which is characterised by a mixture of low density housing and agricultural land holdings nearby.

Description

The subject is a regular shaped site with a generous frontage on to the Shore Road and is very accessible via the Moneynick Road, which connects the settlement with the main road network (the A6) between Belfast and Londonderry/Derry.

Site Characteristics

Area : 1.98 acres (0.801 hectare)
Frontage : c. 276 ft (c. 84 metres)

Site Plan



VAT



Price

Offers in the region of £100,000 exclusive.

Title

We understand that the subject site is held by way of a Freehold Title. Title can be inspected by prior appointment at: -

Cleaver Fulton Rankin Solicitors 50 Bedford Street Belfast BT2 7FW

Contact: Ms Jeanette Donohoe



Planning

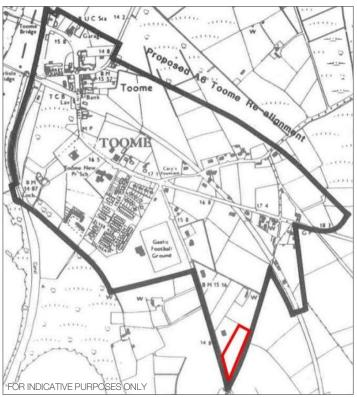
The subject sits within Toome's settlement limit and is identified as "White Land" in the Antrim Area Plan 1984 - 2001.

We understand that the site previously received planning approval (T/2007/0498/F) for a housing development comprising 2 no. detached, 14 no. semi-detached and 3 no. townhouses as at 23rd December 2008.

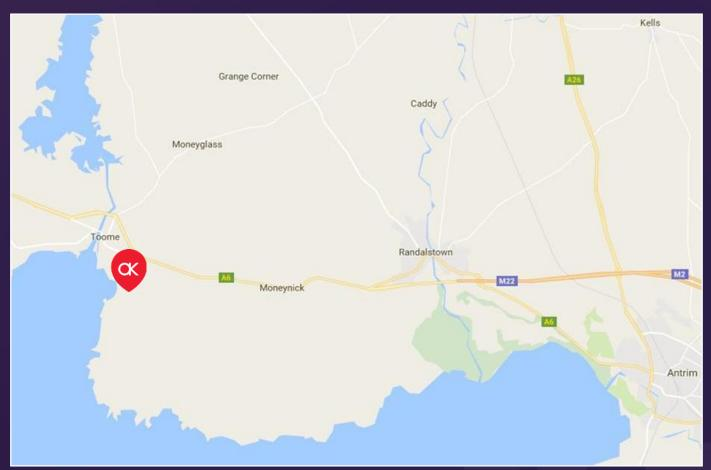
Whilst foundations for a single unit appear to have been excavated, prospective parties should satisfy themselves with respect to the extent of the work carried out to date and also any appropriate future development opportunities.



Area Plan Extract



Location Map



FOR INDICATIVE PURPOSES ONLY

Osborne King

The Metro Building 6-9 Donegall Square South Belfast BT1 5JA

T: 028 9027 0000 F: 028 9027 0011

E: property@osborneking.com

JOHN COYLE T: 028 9027 0029 M: 077 3081 1885 john.coyle@osborneking.com

JONATHAN KEYS T: 028 9027 0004 M: 079 0863 0502

jonathan.keys@osborneking.com



MISREPRESENTATION ACT 1967

The premises are offered subject to contract, availability and confirmation of details. The particulars do not form part of any contract and whilst believed to be correct, no responsibility can be accepted for any errors. None of the statements contained in the particulars are to be relied upon as statements of fact any attending purchasers or lessees must satisfy themselves by inspection or otherwise as to the correctness of those statements. The vendors or lessors do not make or give Osborne King and Megran Limited or any person in its employment, any authority to make or give any representation or warranty whatsoever in relation to this property. Unless otherwise stated, all prices and rentals quoted are exclusive of any Value Added Tax to which they may be subject. These particulars are issued on the understanding that all negotiations are conducted through this company. Osborne King & Megran Limited. Registered in Northern Ireland No. 27969. Registered Office: The Metro Building, 6-9 Donegall Square South, Belfast, BT1 5JA. Any maps / Plans based on the Ordnance Survey Map with the sanction of the controller of H.M. Stationery Office Crown Copyright Reserved Licence No. CS 369. This plan is for convenience only. Its accuracy is not guaranteed and shall not be deemed to form part of any contract. Reproduced with the consent of Goad Cartographers Ltd, Old Hatfield.